CITY OF DURHAM
DEPARTMENT OF PARKS AND RECREATION

2019
TRAIL IMPLEMENTATION
PROGRAM









PRESENTATION OUTLINE

- Durham's Trails
- Review of the draft Trail Implementation Program
 - Trail Network Review
 - Priority Trail Corridor Feasibility Analysis
 - Draft Document and Components
- Next Steps












DURHAM'S TRAILS

- First Trail: Ellerbe Creek Trail Phase I (1985)
- Most Recent Trail: West Ellerbe Creek Trail Phase II (2018)
- 37 Years between 1985 2022 (today)
- 31.8 Total Miles of Trail
- 0.86 miles of trail per year









DURHAM'S TRAILS

(A Quick Peer City Review)


City	Trail Mileage	Population	Trails/100k Pop
Durham	31	283,506	11 miles/100k (rounded)
Raleigh	115	467,665	25 miles/100k (rounded)
Chapel Hill	18	61,960	30 miles/100k (rounded)
Cary	80	174,721	46 miles/100k (rounded)

Population data from U.S. Census Bureau April 1, 2020 Estimates

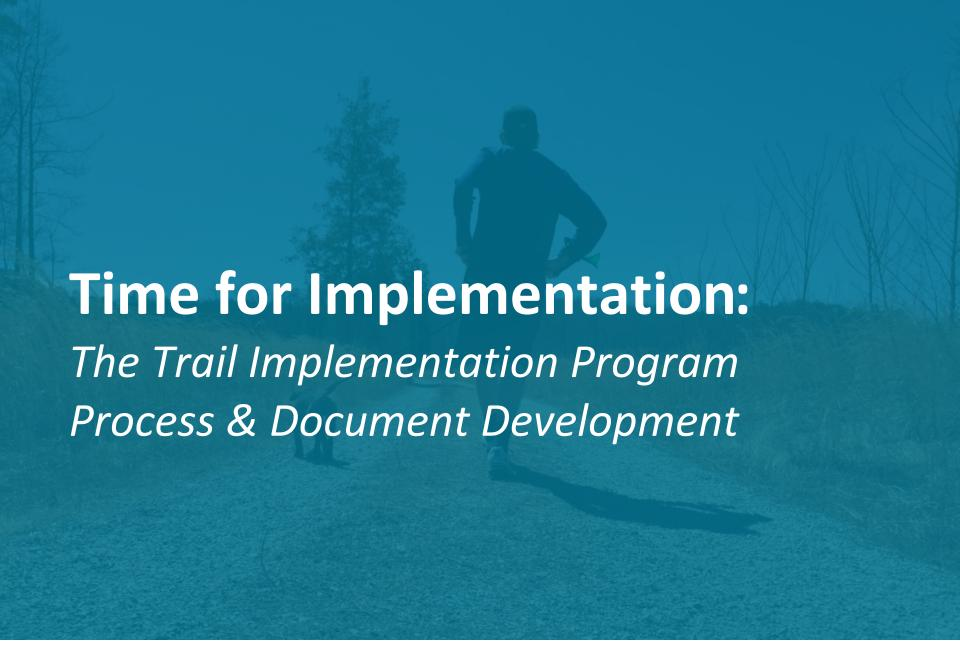




2011 MASTER PLAN PROGRESS



TRAIL NAME	LIMITS	LENGT H (MILES)
R. Kelly Bryant Pedestrian Bridge (2012)	Alston Avenue to Lakeland Street	0.3
American Tobacco Trail (2014)	NC 54 to Chatham County line	4.1
West Ellerbe Creek Trail Phase II (2018)	Westover Park to Broad Street	1.7



















WHY THIS STUDY - Lessons Learned

- Right-of-Way Acquisition
- Design Constraints
- Cost Estimates vs.
 Construction Bids

- Funding Strategy
- Permitting Challenges









STUDY OVERVIEW/Scope of Work

TRAIL
NETWORK
REVIEW

STRATEGIC CORRIDOR FEASIBILITY

PROGRAM
DOCUMENT

Review + Update
Recommendations in
2011 Trails &
Greenways Master
Plan

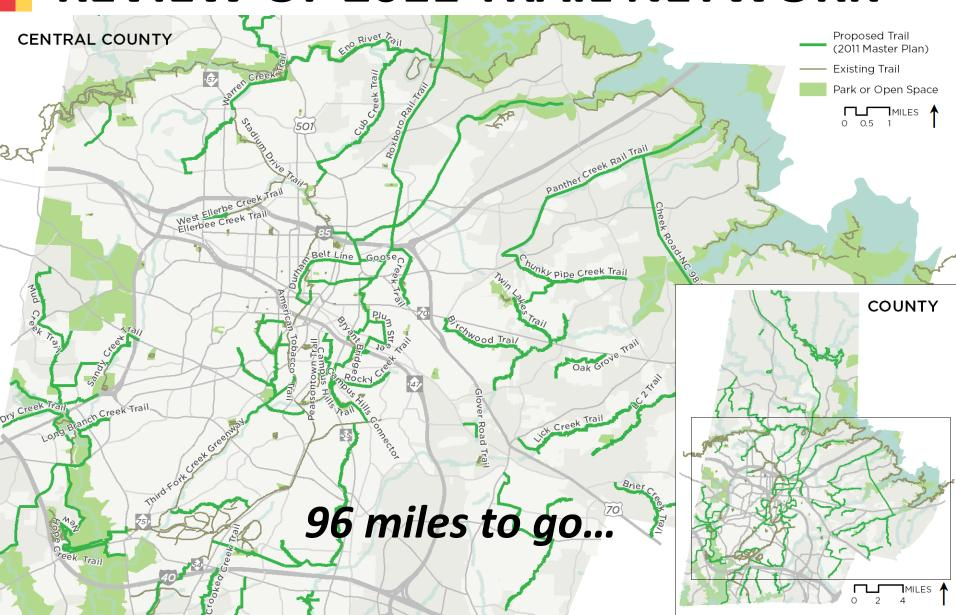
Evaluation of
Priority Trail
Alignments & Pre
-Engineering

Updated
Recommendations,
Cost Estimates,
Trail Design Manual,
& Funding Strategy





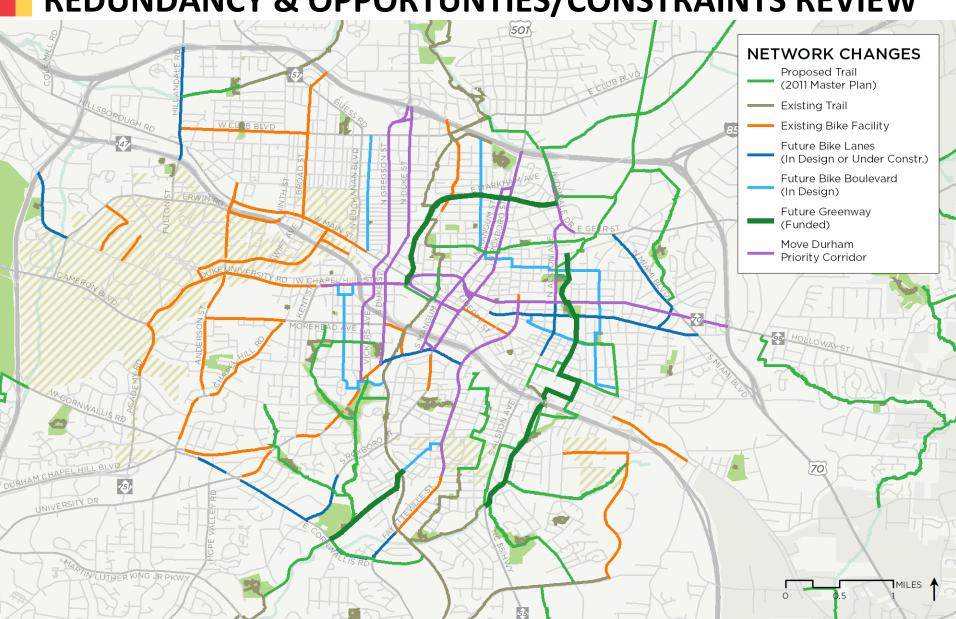
REVIEW OF 2011 TRAIL NETWORK







REDUNDANCY & OPPORTUNTIES/CONSTRAINTS REVIEW







STUDY OVERVIEW/Scope of Work

TRAIL
NETWORK
REVIEW

STRATEGIC CORRIDOR FEASIBILITY

PROGRAM
DOCUMENT

Review + Update
Recommendations in
2011 Trails &
Greenways Master
Plan

Evaluation of Nine
Priority Trail
Alignments & Pre
-Engineering

Updated
Recommendations,
Cost Estimates,
Trail Design Manual,
& Funding Strategy

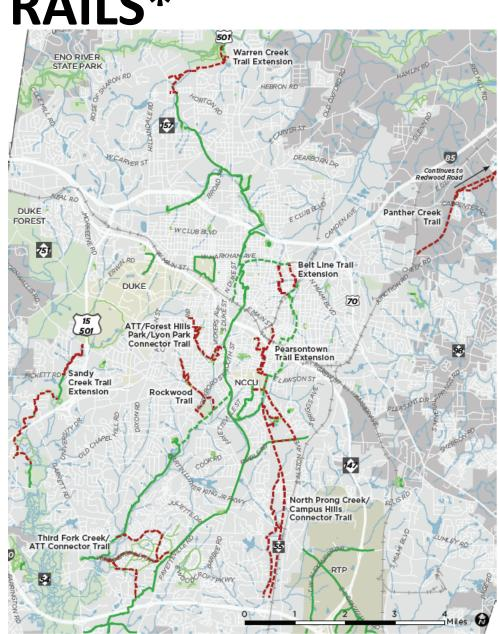




NINE PRIORITY TRAILS*

- Downtown Rail-Trail Connector to R. Kelly Bryant Trail
- Pearsontown Trail Extension
- ATT/Forest Hills Park to Lyon Park Connector Trail
- Rockwood Trail
- North Prong Creek Trail/ Campus Hills Connector Trail
- Third Fork Creek Tributary Trail
- Warren Creek Trail Extension
- Sandy Creek Trail Extension
- Panther Creek Rail-Trail

*Selected by DOST







FEASIBILITY & PRIORITIES

CONSTRUCTABILITY FACTORS



COMMUNITY CONTEXT FACTORS







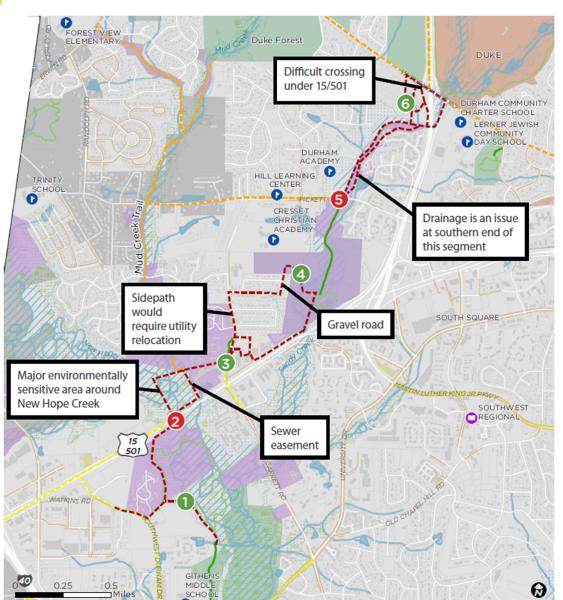
SITE ANALYSIS







ALIGNMENT EVALUATIONS



- Alignment Alternatives included in evaluation
- Connectivity to other facilities





Downtown Rail-Trail to R. Kelly Bryant Trail Connector

- Access to many downtown destinations
- Connects the Rail-Trail to the R. Kelly Bryant Trail
- Avondale Drive is a "Move Durham" priority corridor
- Potential alternative alignment along Rosetta and Gearwood
- COST: \$4,067,000

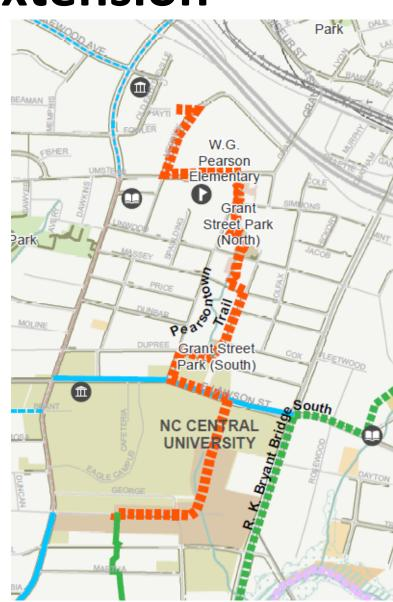






Pearsontown Trail Extension

- Access to NCCU, Hayti Heritage Center, Durham County Library
- Connections to existing
 Pearsontown Trail, Rocky Creek
 Greenway, bike lanes on Lawson
 Street, and R. Kelly Bryant Trail
- Alternative transportation corridor to Alston Avenue
- Located in a "transportation disadvantaged" area
- COST: \$4,519,000

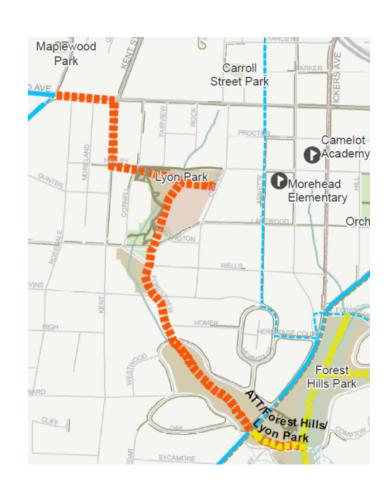






ATT/Forest Hills Park to Lyon Park Connector

- Parallels the Rockwood Trail
- Connects the Lyon Park neighborhood to the American Tobacco Trail and Morehead Avenue
- Access to Morehead Montessori Elementary School and Lyon Park
- Connection of bicycle lanes on University Drive
- COST: \$4,300,000

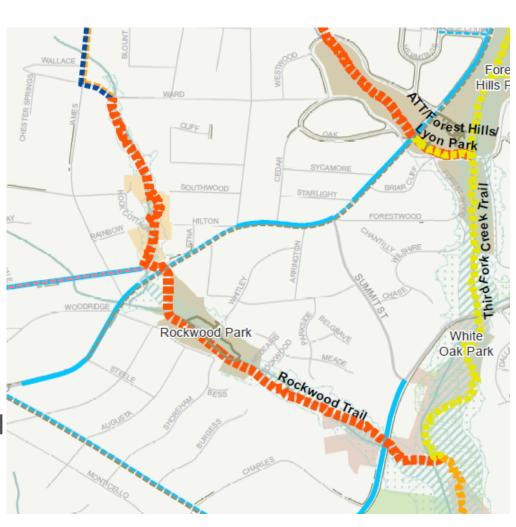






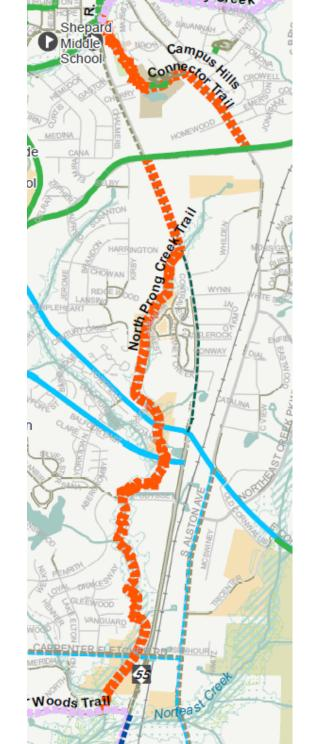
Rockwood Trail

- Parallels the proposed ATT/Forest Hills to Lyon Park Connector Trail
- Access to Rockwood Park and Weaver Street Recreation Center
- Provides connection across
 University Drive/US 15-501
 Business
- Connects to bike lanes on Roxboro Street and Chapel Hill Road
- Runs along the floodway
- COST: \$10,023,000



North Prong Creek Trail/Campus Hills Connector

- Connects to the existing Pearsontown-Rocky
 Creek Greenway and the R. Kelly Bryant Trail
- Alternative transportation route (parallels Highway 55)
- Access to NCCU, Shephard Middle School, employment centers, and neighborhood walking trails
- Developer-built project partnership
- Proposed alignment follows the North Prong Creek
- COST: \$13,880,000







Third Fork Creek Tributary Trail

- Connection
 between existing
 ATT and Third Fork
 Creek Trails
- Within walking distance of Southwest Elementary School and neighborhood trails



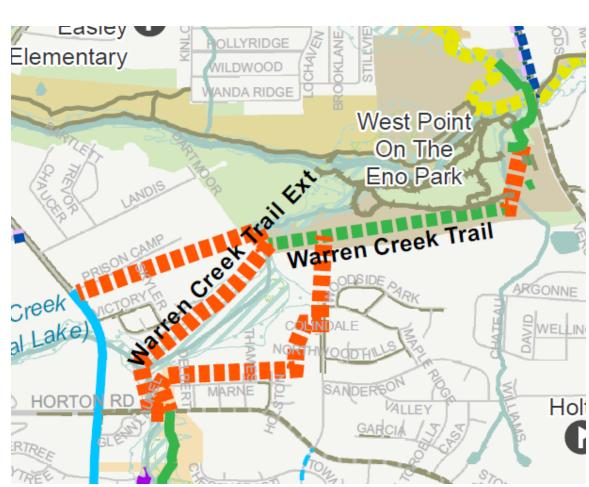
- Potential alignment runs along narrow wetlands and floodways and is located in Jordan Lake Protected Area
- Possibility of exploring unpaved trail recommendation (maintenance, ADA, etc.)
- COST: \$2,804,000





Warren Creek Trail Extension

- Connects existing
 Warren Creek Trail with
 pedestrian bridge over
 the Eno River
- Recreational asset & transportation corridor
- Potential for a portion of trail to be constructed by WestPoint development
- Potential alternative alignments along a planned sewer line project



Trail has previously been submitted for CIP funding

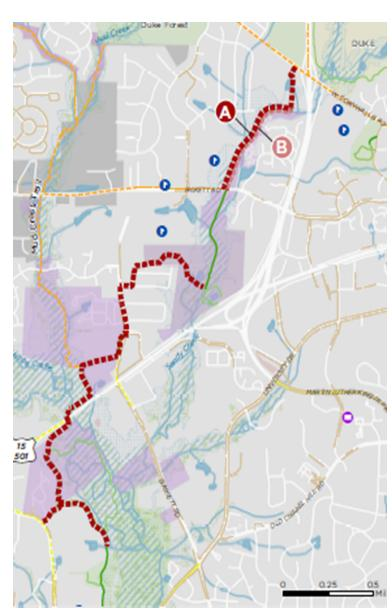
COST: \$9,145,000





Sandy Creek Trail Extension

- Most of the trail is in the Sandy Creek floodway or floodplain
- Connects to Patterson Place, several neighborhoods, Old Chapel Hill Road Park, and Sherwood Githens Middle School
- Links several neighborhoods to the existing Sandy Creek Park and Sandy Creek Trail
- Links to Cameron Blvd/Duke University area
- Traverses many private properties, some have conveyed easements
- COST: \$16,114,000

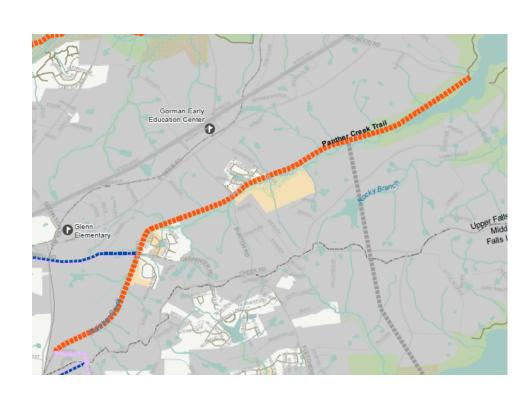






Panther Creek Trail

- Connection from Cheek Road to Falls Lake and Mountains-to
 -Sea Trail
- Within the Jordan Lake
 Protected Area and Jordan
 Lake Critical Area
- Located along an abandoned rail line with right-of-way reverted back to adjacent property owners
- Largely recreational use trail, partnering with Durham County is key for the success of this project.
- COST: \$10,599,000







STUDY OVERVIEW/Scope of Work

TRAIL
NETWORK
REVIEW

STRATEGIC CORRIDOR FEASIBILITY

PROGRAM
DOCUMENT

Review + Update
Recommendations in
2011 Trails &
Greenways Master
Plan

Evaluation of
Priority Trail
Alignments & Pre
-Engineering

Updated Priority Trail
Recommendations,
Cost Estimates,
Trail Design Manual,
& Funding Strategy





PRIORITY TRAILS: Implementation & Funding Strategy

- Alignment Options
- Probable Costs
- Permitting Needs
- Funding Strategy
 - City CIP
 - NCDOT SPOT Process
 - Grants
 - Agreements through the Development Review process







Funding Strategy & DOST Priorities

FEDERAL TRANSPORTATION FUNDING (competitive NCDOT SPOT process)

- Downtown Rail-Trail Connection to RKBB Trail (\$4,067,000)
- Pearsontown Trail Extension (\$4,519,000)
- ATT/Forest Hills Park/Lyon Park Connector Trail (\$4,300,000)

CITY CAPITAL IMPROVEMENT PROGRAM (CIP) FUNDING

- Rockwood Trail (\$10,023,000)
- North Prong Creek/Campus Hills Connector Trail (\$13,880,000)

CITY CIP/PRIVATE PARTNERSHIPS (Grants/Development Agreements)

- Third Fork Creek/ATT Connector Trail (\$2,804,000)
- Warren Creek Trail Extension (\$9,145,000)
- Sandy Creek Trail Extension (\$16,114,000)
- Panther Creek Trail (\$10,599,000)
 - ❖ The Panther Creek Trail does not perform strongly across the City's priority metrics. It is recommended that this trail be pursued in partnership with Durham County.

Next Steps:

- Collaborate interdepartmentally to create an appropriate Equitable Public Engagement Strategy and timeline n conformance with the Equitable Engagement Blueprint.
- Conduct quitable ublic ngagement with a focus on the ine priority trail corridors.
- Incorporate public comment and influence into ecision making for priority trail corridors.
- Prioritize projects for funding based on input received.





Thank You

Lindsay R. Smart, AICP, CPTED-CPD Lindsay.Smart@DurhamNC.gov Parks and Recreation, City of Durham



