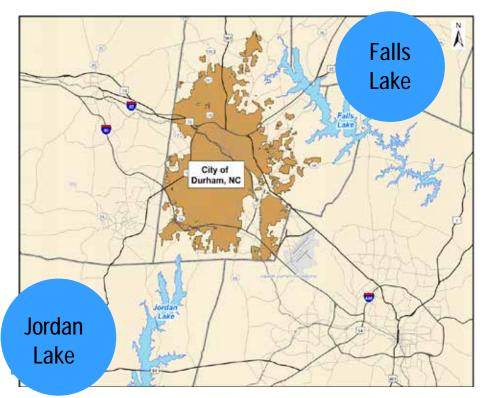


Update on the South Ellerbe Restoration Project October 10, 2019

Durham's Nutrient Sensitive Waters



Falls Lake Nutrient Management Strategy Rules

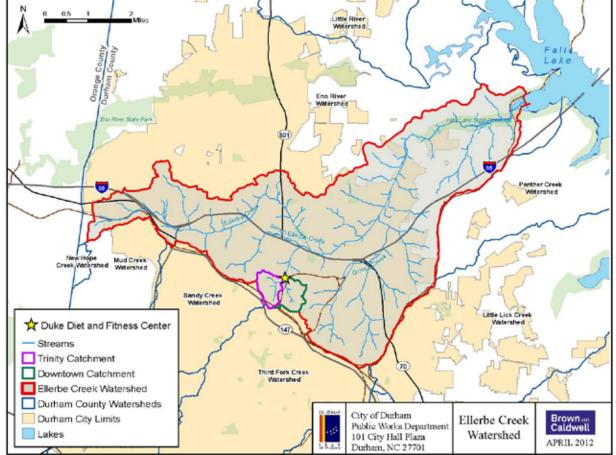
Jordan Lake Nutrient Management **Strategy Rules**

















Why is this site unique?







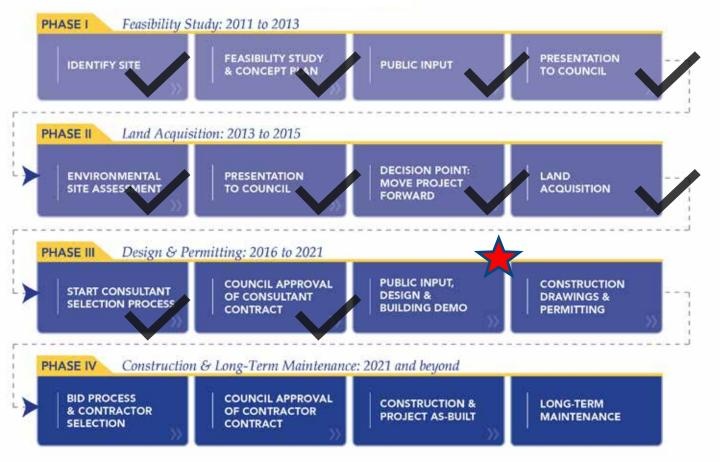


Project Goals

- Help City comply with Falls Lake Rules by reducing the nitrogen and phosphorus transported to Falls Lake
- Improve water quality of Ellerbe Creek
- Create a community asset













Engaging the Community

















Engaging the Community

"Assessing Equitable Outreach for the South Ellerbe Stormwater Project"





A mediados de la década de 1950, los dos arroyos esté ubicados en la propiedad fueron alteradas para neemitir la construcción en el sitio

Hoy, un solo arroyo alterada pe el ecosistema natural ayudarà i vida acuática, y crear un espac el área tendrá acceso a sender y señales interpretativas.

POR QUE ESTE PROYECTO Este proyecto para restaurar na ayudará a la ciudad de Durham gobierno del estado de North C de las aguas pluviales que fluyi pluviales.

struidos antes de que estos nui y por eso las aguas pluviales di Sesion de

Además, este proyecto para rei al 02 de Abrs 2016 beneficios adicionales hasta los 5:30 - 7:30 de la tarde de Ellerbe Creek y South Ellerb Duram County undaciones, meiorar de la salui. Human Services Building. tes como zinc, bacterias, sedim

Proyecto para restaurar naturalmente las aguas pluviales de South Ellerbe

La Cudad de Durham Departamento de Obras Públicas desea recibir los comentanos de los vecinos cercanos. Te invitamos a la siquiente exossición de proyectos para que nos cuentes tus persamientos y aporter fus ideas. Sus comentarios son valosos y queremos aseguramos de que: DURHAM usted es capaz de disfrutar de este nuevo espacio verde

La Ciudad están prepando la construcción de un proyecto ubicado en la dirección 808 W Trinty Ave. El provedo esta diseñado para tramformer el área en un hábito natural para restaurar y controlar las aquas

El proyecto reducirá la contamina-

La zona es naturatmente situado más bajo al centro de Dumam y atrecedores vecindades. La acumulación de Hoy, se requieren nuevos proyi legus de Ituva de estas áreas fluye en un arroyo que conduce a South Ellerbe Creek antes de drenar en al lago. tar dispositivos de tratamiento (dercano de Falla Lake, un importante represa de agua potable para la región

grama de la ciudad, el condado. El nuevo ecosporma natural hará más terto el agua, permitiendo que las plantas y el suelo especializados construcción más antiguos en a tratar un poco la contaminación y mejoren la vida soutidos. Toda la comunidad se beneficiará con tener las

Información Pública

414 East Main Street Emphados el habito español



Puede encorerar información específica sobre el proyecto en itt påging web det provects i http://durhamnc.gov/1616/

Si no puede atender pero desea compartir sua ideas ecoreel proyecto, por favor contactar Lance Fontaine con el Departamento de Obras Públicas a (919) 560-4326, ext. 30257 | Lance Fontaine@DurnamNC gov









DurhamNC.gov

Feedback & Support

The News&Observer

Durham City Council moving forward with purchase of Duke Diet and Fitness Center site

THE COUNCIL PRODUCTION OF THE COUNCIL IS NOT THE COUNCIL IN MOVING FORWARD WITH ACQUIRING THE COUNCIL IS MOVING FORWARD WITH ACQUIRING THE COUNCIL IS MOVING FORWARD WITH ACQUIRING THE FORMAT DURA DIet and Fitness also to turn it into a scormwater cleaning wedand.

"It's a terrific opportunity," Councilman Don Moffitt said Thursday.

The council plans to your The The Council Dura Don Moffitt Said Thursday.

Wetlands and a boardwalk coming to downtown
Durham

BY DAWN BAUMGARTNER VAUGHAN dvaughan@horaldsun.com

April 24, 2018 06:38 PM

DURHAM � Wetlands, a boardwalk and new trails are in the works near downtown Durham.

They're part of a stormwater-runoff project and future wetland park within walking distance of Durham Central Park, Duke's East Campus and the neighborhoods around them.

Visitors will be able to see the South Ellerbe stormwater restoration project along most of the block of West Trinity Avenue from North Duke Street to Washington Street. An entrance and part of the project will also be visible at the intersection of Trinity Avenue and North Duke Street.







"This project is so exciting! It is an innovative approach to a problem that usually gets ignored – urban stormwater management"

"This is an exciting opportunity to create wildlife habitat, recreational and educational facilities"

"I am ecstatic that you are doing this - more nature and water downtown - much needed!"









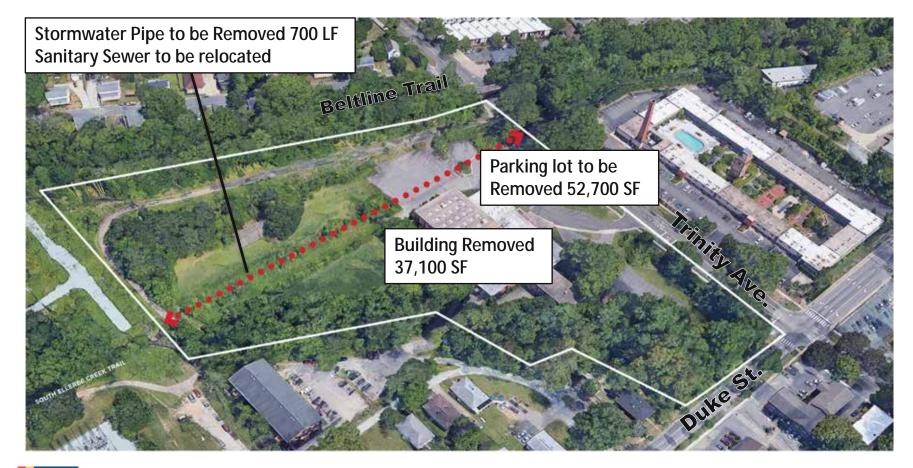


Concept and Design Update













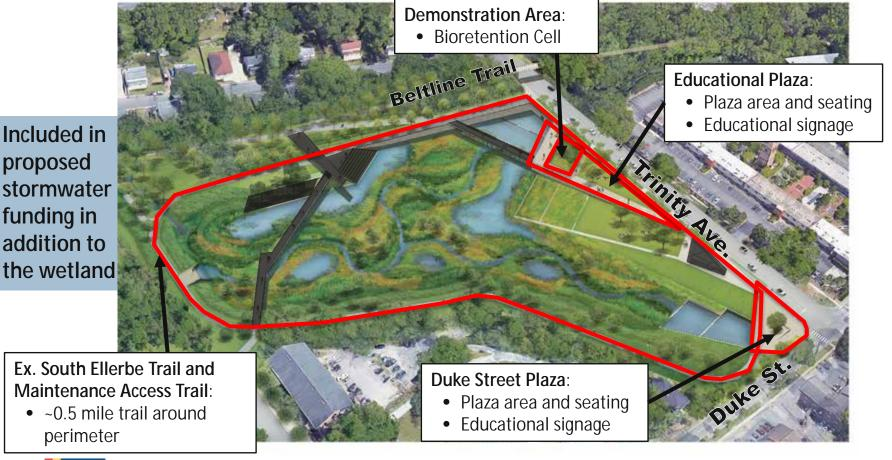




















Beltline overlook ~ \$ 630k* Stadium seating areas Beltline Trail ~ \$208k* (each) Small **Pavilion** ~ \$150k* Trinity Boardwalk Wetland Duke St. ~ \$170k* Boardwalk and Plaza ~ \$479k*

NOT included in proposed stormwater funding









Budget and costs

Item	Cost	
9-acre Parcel Acquisition	\$1,000,000	Complete
Design, Permitting, Public Outreach, Construction Administration	\$1,685,698	In Progress
Building Demolition & UST Removal	\$456,027	Complete
Soil Removal, Grading and Preparation	\$2,200,000	In Progress
Construction of wetland*	\$12,500,000	To be completed
Tota	\$17,841,725	

DurhamNC.gov









^{*} Includes erosion control, mobilization & demobilization, traffic control, construction administration, and additional design

Why Cost Increases?

- Inflation
- Increased unit costs for construction materials
- More detailed topographic and design information
- Sewer relocation costs increased

- Additional components utilities such as Duke Energy pole relocations
- Original cost included minimal features
- Percentage-based costs increase as subtotal costs increase







Up Next



- Permitting and utility coordination
- Soil removal and disposal
- Design









Thank You!



Contact Information:

Sandi Wilbur, PE Sandra.Wilbur@durhamnc.gov (919) 560-4326 ext.30286

Megan Walsh, PE Megan.Walsh@durhamnc.gov (919) 560-4326 ext.30220







